

April 26, 2012

Ms. Kimberly D. Bose, Secretary Federal Energy Regulatory Commission 888 First Street, NE Washington, DC 20426 ANR Pipeline Company

717 Texas Street, Suite 2400 Houston, TX 77002-2761

John A. Roscher Director, Rates & Tariffs

 tel
 832.320.5675

 fax
 832.320.6675

 email
 John_Roscher@TransCanada.com

 web
 www.anrpl.com

Re: ANR Pipeline Company System Map Filing Docket No. RP12-____-

Dear Ms. Bose:

ANR Pipeline Company ("ANR"), pursuant to Section 4 of the Natural Gas Act and Part 154 of the Federal Energy Regulatory Commission's ("FERC" or "Commission") regulations,¹ submits for filing certain revised tariff sections, as listed in Appendix A, to be part of its FERC Gas Tariff, Third Revised Volume No. 1 ("Tariff"). The purpose of this filing is to update ANR's system maps in compliance with the annual filing requirements in Section 154.106 of the Commission's regulations. ANR respectfully requests that the Commission accept these tariff sections to become effective May 28, 2012.

The names, titles and mailing address of the persons to who correspondence and communications concerning this filing should be directed are is follows:

* M. Catharine Davis	John A. Roscher
Vice President, US Pipelines Law	Director, Rates & Tariffs
ANR Pipeline Company	* Joan F. Collins
717 Texas Street, Suite 2400	Manager, Tariffs and Compliance
Houston, Texas 77002-2761	ANR Pipeline Company
Tel. (832) 320-5509	717 Texas Street, Suite 2400
Fax (832) 320-6509	Houston, Texas 77002-2761
Catharine_davis@transcanada.com	Tel. (832) 320-5651
	joan_collins@transcanada.com

* Persons designated for official service pursuant to Rule 2010.

¹ 18 C.F.R. Part 154 (2012).

Statement of Nature, Reasons and Basis for Filing

Section 154.106 of the Commission's regulations requires that pipeline tariffs include a map showing the general geographic location of principal pipeline facilities and points where service is rendered. Furthermore, the regulations require that pipelines revise existing maps to reflect major system changes. Accordingly, ANR is submitting the instant filing to update its system maps to reflect such changes for the calendar year ending December 2011.

Effective Date

ANR requests that the revised tariff sections, submitted herein and listed in Appendix A, be made effective May 28, 2012.

Other Filings Which May Affect This Proceeding

There are no other filings before the Commission that may significantly affect the changes proposed herein.

Material Enclosed

In accordance with Section 154.7(a)(1) of the Commission's regulations, ANR is submitting an eTariff XML filing package, which includes:

- 1. This transmittal letter;
- 2. The clean tariff sections (Appendix A); and
- 3. A marked version of the tariff sections (Appendix B).

Certificate of Service

As required by Section 154.7(b) and 154.208 of the Commission's regulations, copies of the filing are being served on all of ANR's existing customers and upon any interested state regulatory agencies. A copy of this letter, together with other attachments, is available during regular business hours for public inspection at ANR's principal place of business.

Pursuant to Section 385.2005 and Section 2011(c)(5), the undersigned has read this filing and knows its contents, and the contents are true as stated, to the best of his knowledge and belief. The undersigned possesses full power and authority to sign such filing.

Any questions regarding this filing may be directed to Joan Collins at (832) 320-5651.

Respectfully submitted,

John a. Roscher

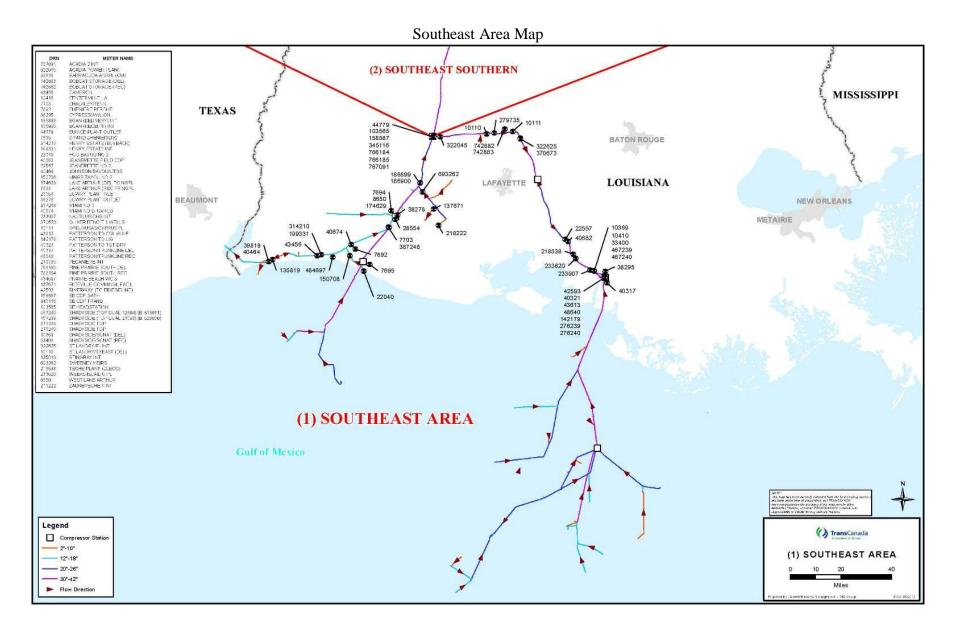
John A. Roscher Director, Rates & Tariffs

Enclosures

Appendix A

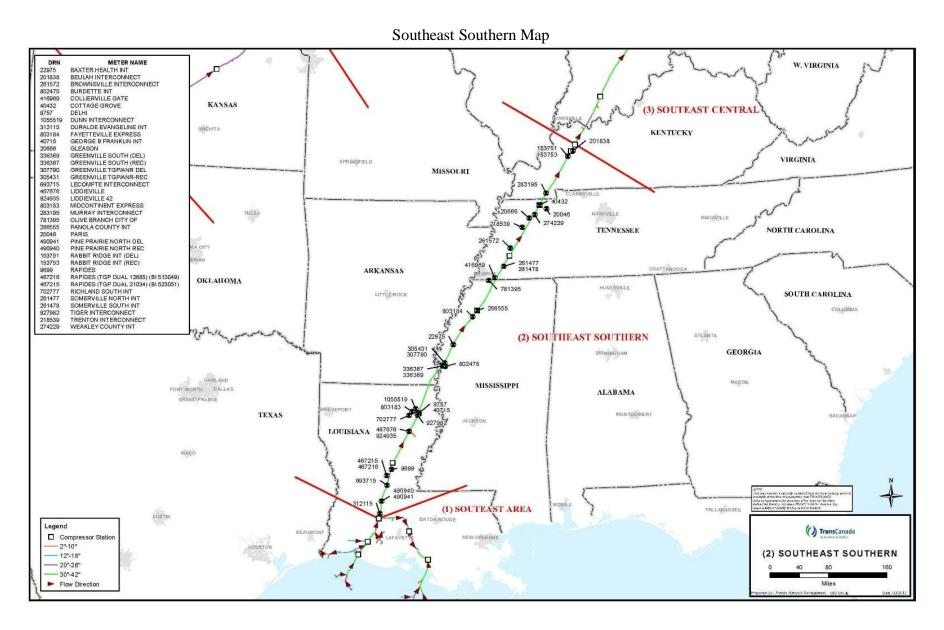
Clean Tariff

<u>Section</u>	Description	Version
3.2	Maps, Southeast Area Map	v.1.0.0
3.3	Maps, Southeast Southern Map	v.2.0.0
3.4	Maps, Southeast Central Map	v.1.0.0
3.5	Maps, Southwest Area Map	v.2.0.0
3.6	Maps, Southwest Southern Map	v.2.0.0
3.7	Maps, Southwest Central Map	v.1.0.0
3.8	Maps, Northern Area Map	v.2.0.0

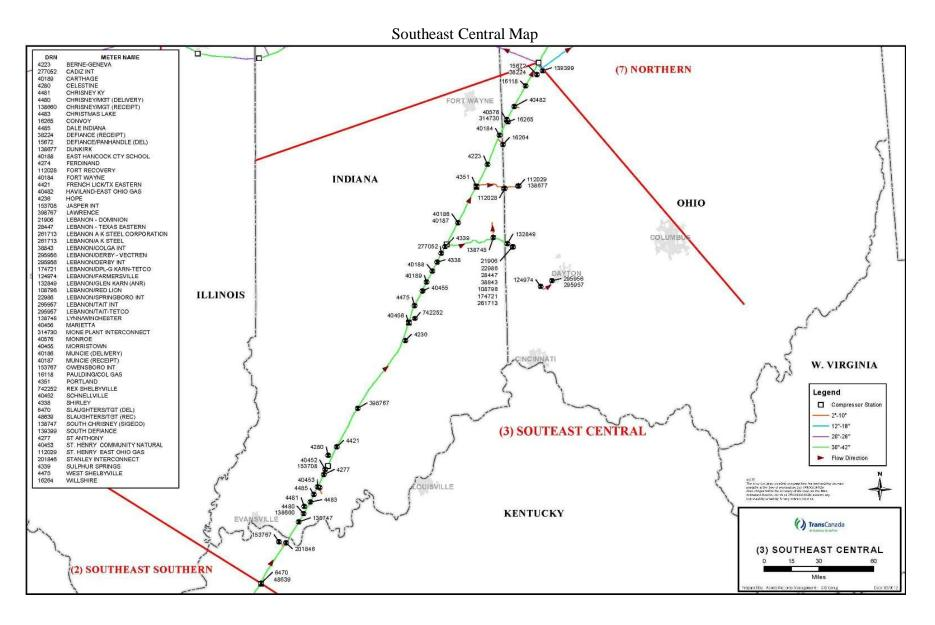


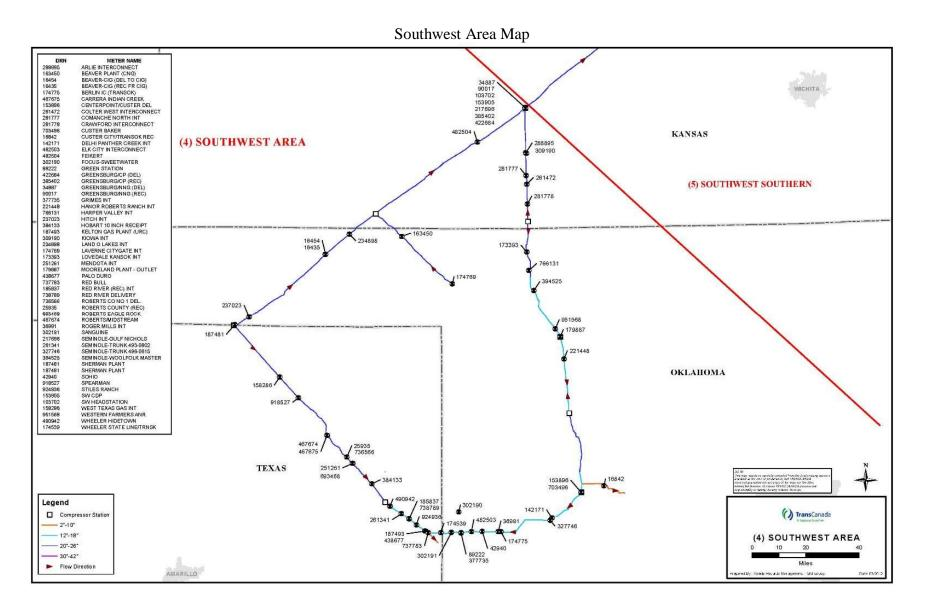
Issued: April 26, 2012 Effective: May 28, 2012

PART 3.3 3.3 - Maps Southeast Southern Map v.2.0.0 Superseding v.1.0.0

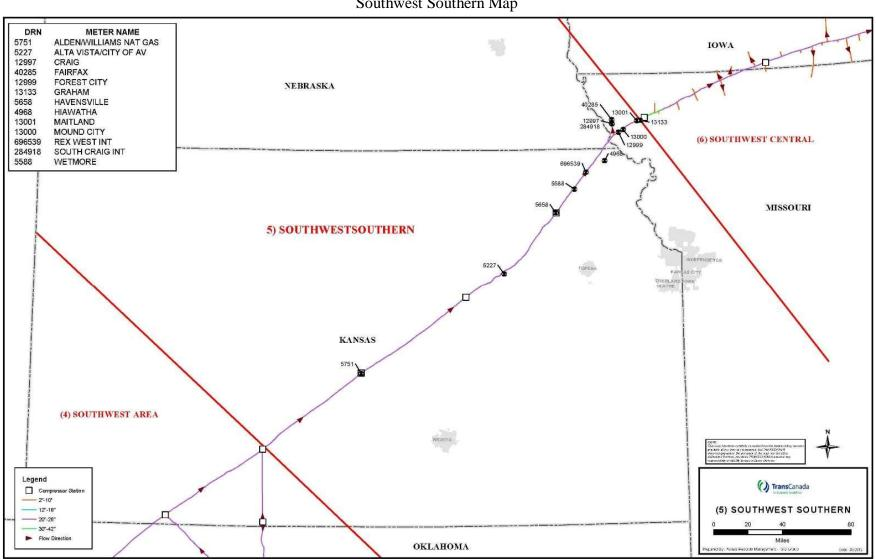


Issued: April 26, 2012 Effective: May 28, 2012



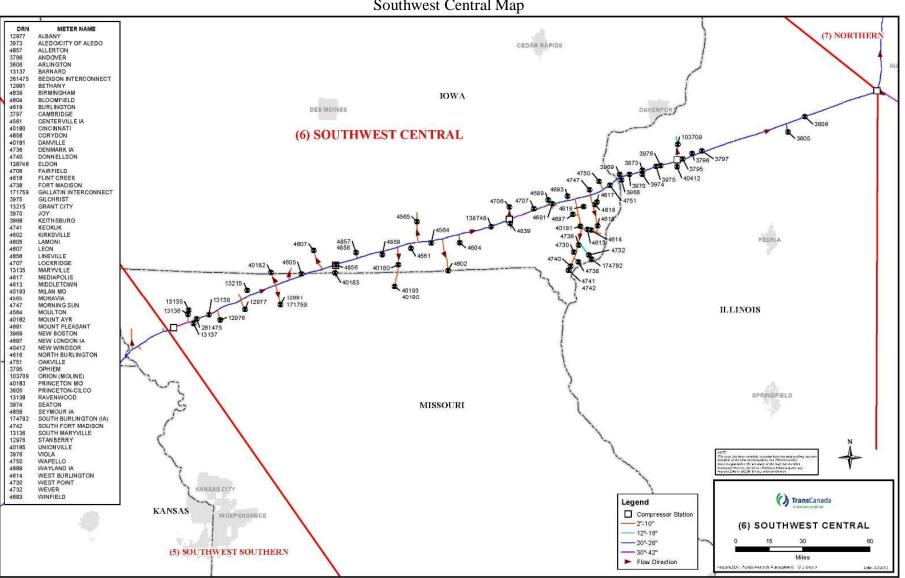


Issued: April 26, 2012 Effective: May 28, 2012



Southwest Southern Map

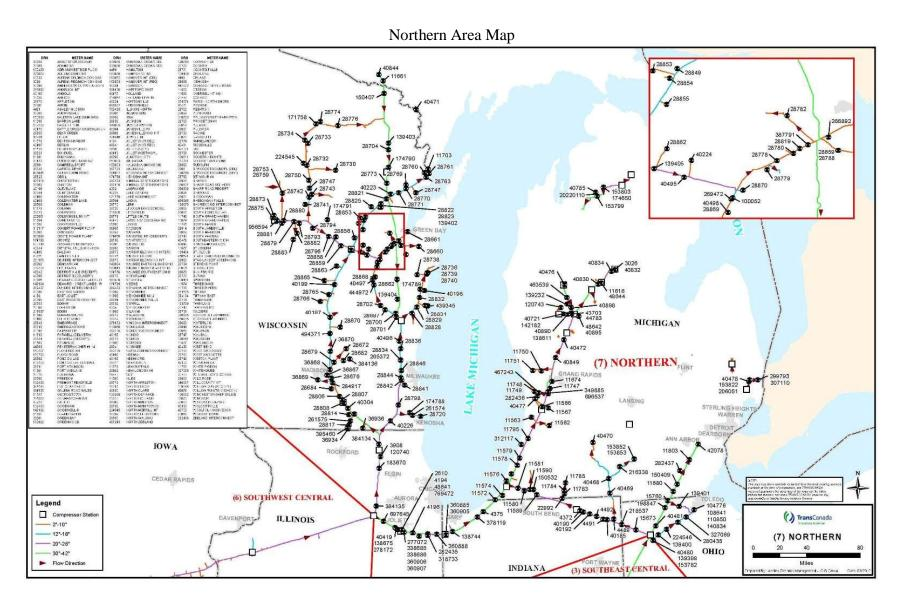
Issued: April 26, 2012 Effective: May 28, 2012



Southwest Central Map

Issued: April 26, 2012 Effective: May 28, 2012

PART 3.8 3.8 - Maps Northern Area Map v.2.0.0 Superseding v.1.0.0

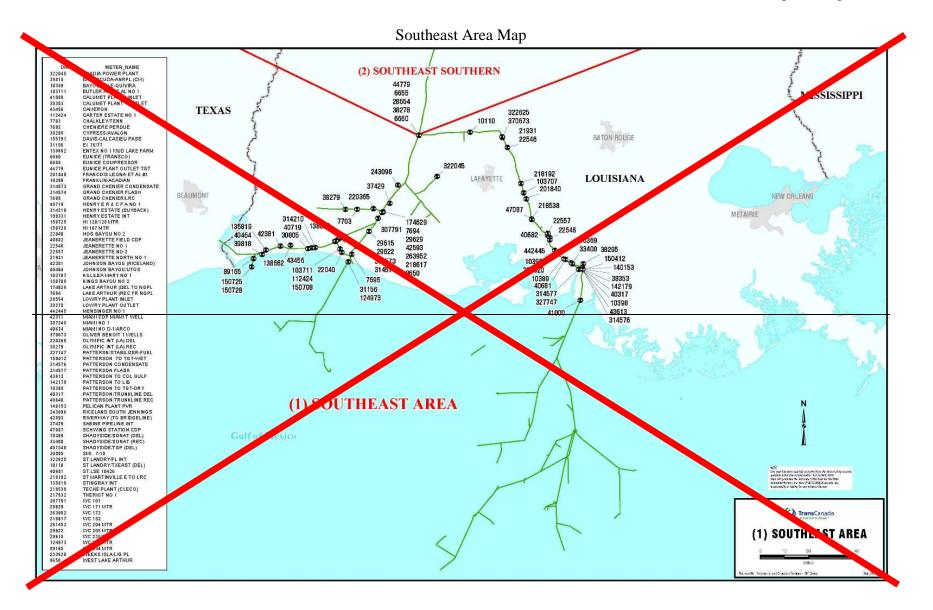


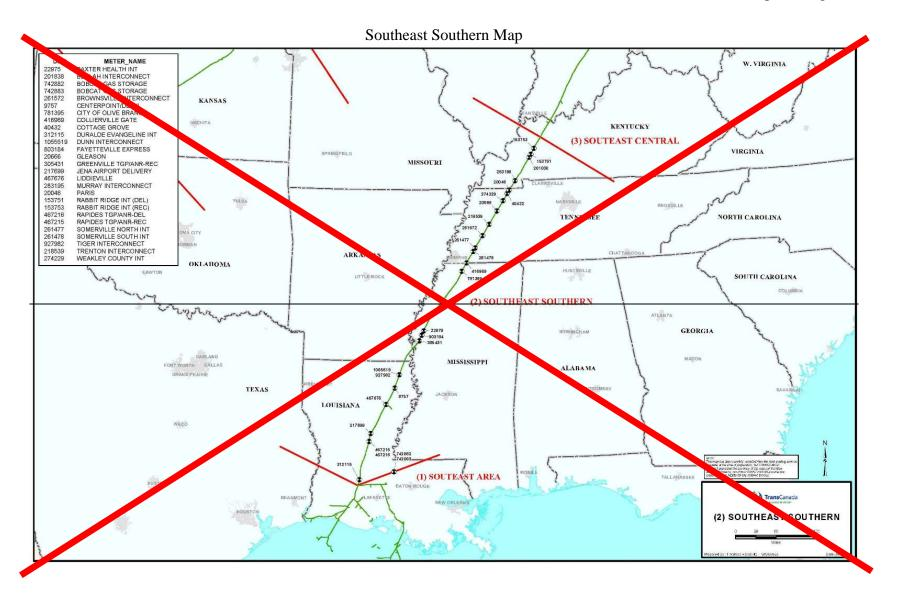
Issued: April 26, 2012 Effective: May 28, 2012

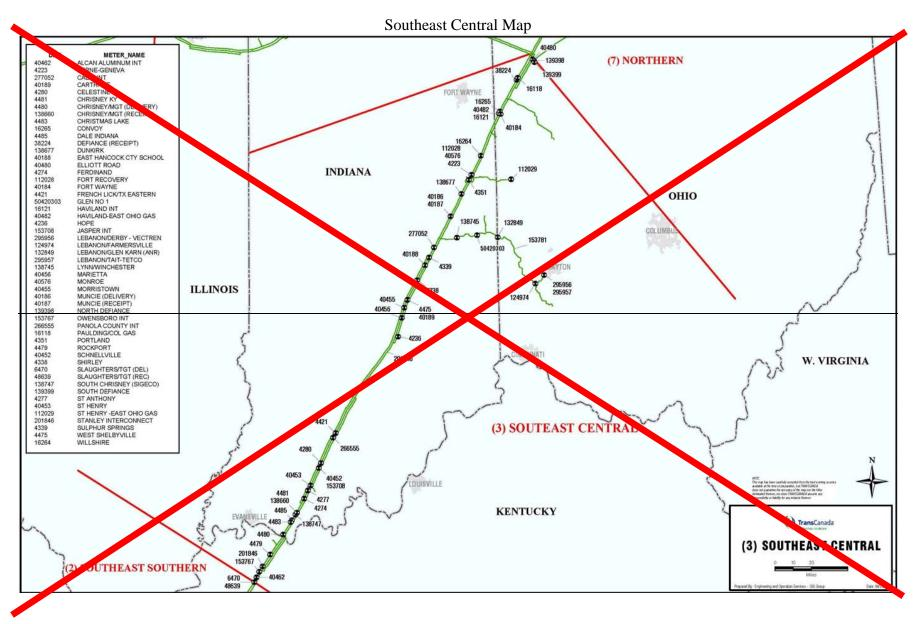
Appendix B

Marked Tariff

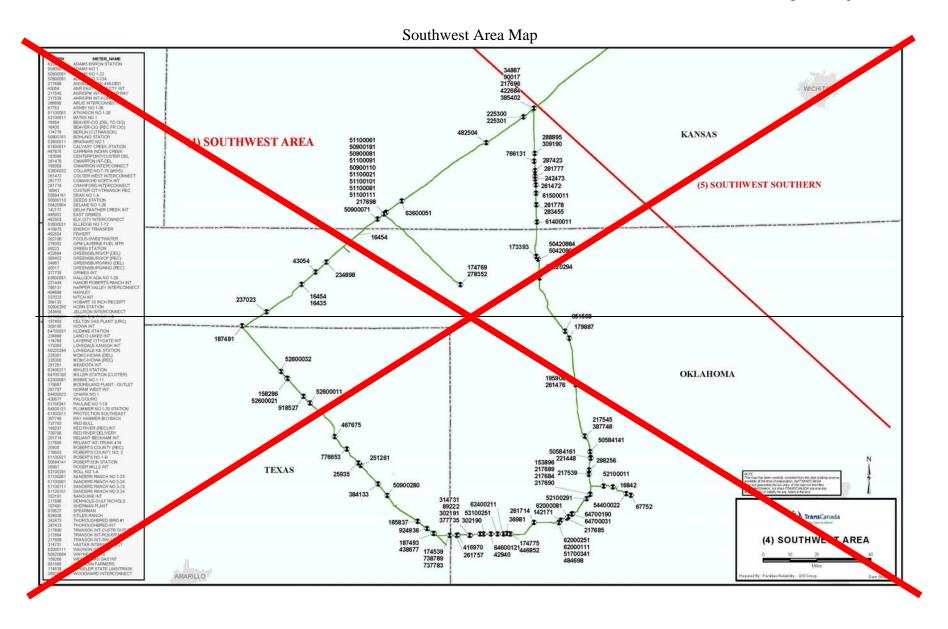
<u>Section</u>	Description	<u>Version</u>
3.2	Maps, Southeast Area Map	v.1.0.0
3.3	Maps, Southeast Southern Map	v.2.0.0
3.4	Maps, Southeast Central Map	v.1.0.0
3.5	Maps, Southwest Area Map	v.2.0.0
3.6	Maps, Southwest Southern Map	v.2.0.0
3.7	Maps, Southwest Central Map	v.1.0.0
3.8	Maps, Northern Area Map	v.2.0.0



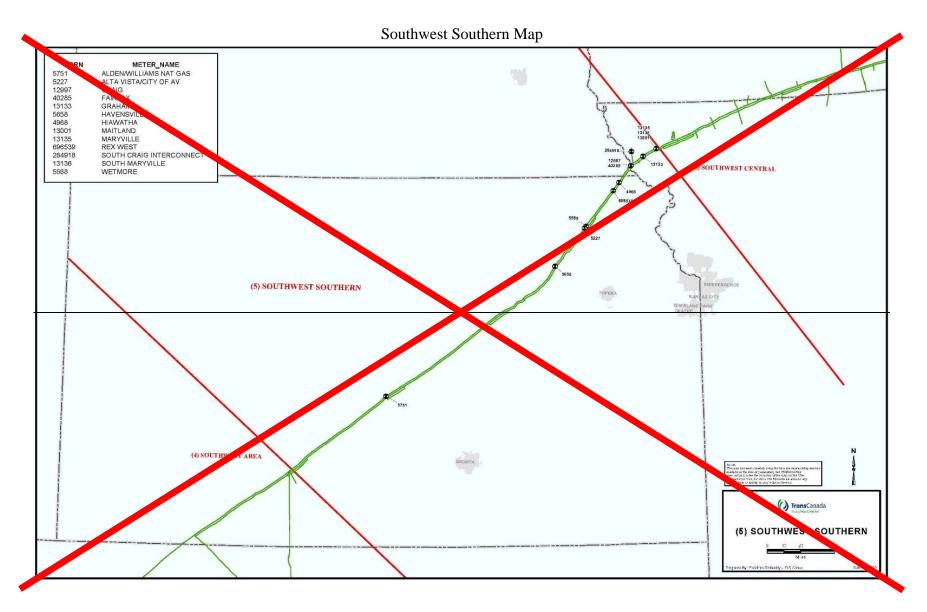


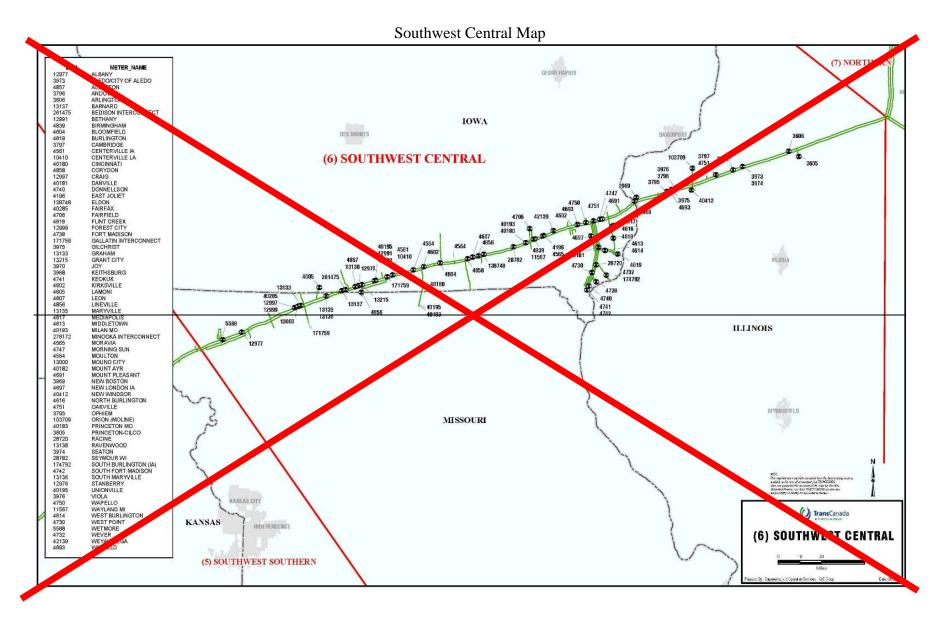


PART 3.5 3.5 - Maps Southwest Area Map v.2.0.0 Superseding v.1.0.0

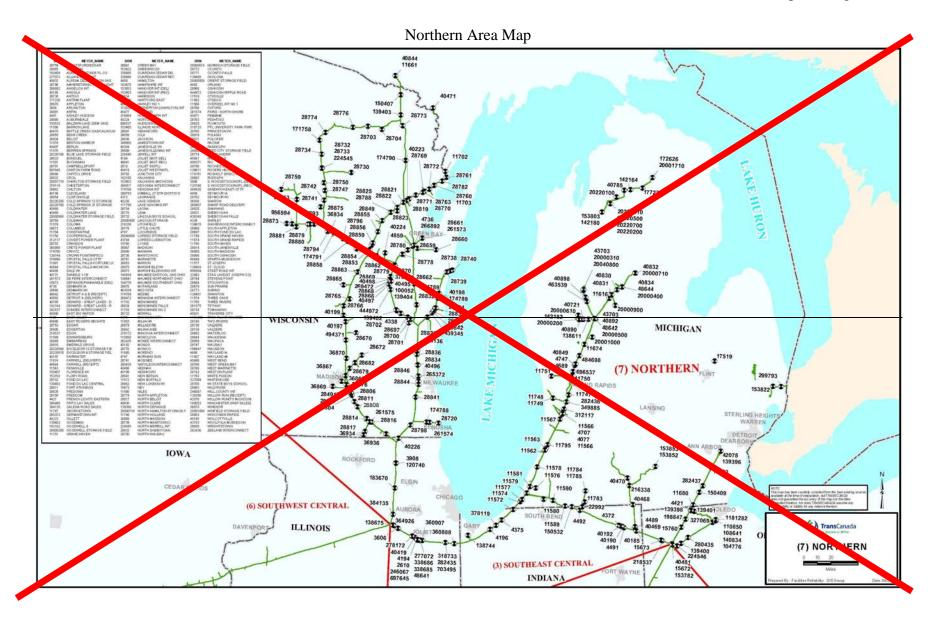


Issued: April 26, 2012 Effective: May 28, 2012





PART 3.8 3.8 - Maps Northern Area Map v.2.0.0 Superseding v.1.0.0



Issued: April 26, 2012 Effective: May 28, 2012